Kasaba Bawada, Kolhapur

Department of Civil Engineering

Date: 28/04/2022

Activity Report

Sr.no.	Particulars	Description
1	Title of activity	Expert Lecture on Disaster Management by Modern
		surveying Instruments
2	Date of activity	26/04/2022
3	Resource person with	Mr. Abhijit Chavan (M:9021552244)
	designation	Total Tech Surveyors & Consultants, Kolhapur.
4	Course	Engineering Surveying
5	CO mapped	C214.4
6	PO Mapped	PO 5
7	Description of activity	1. Explained the different Instruments and its
		applications for Disaster Management.
		2. DGPS, GIS mapping, Digital Auto Level are few
		instruments used in planning of Disaster
		Management.
		3.He also explained to calculate Area, Volume,
		Elevation of any photographed area with the Drone
		Survey images on cloud platform
8	Class	SY
0		100
9	Class strength	180
10	No. of students Present	150
11	Assessment Method	Feedback

Kasaba Bawada, Kolhapur

Department of Civil Engineering

12	Assessment record	Yes
	attached	

4 Activity Photos with caption



Felicitation of Guest Mr. Abhijit Chavan by Prof. M.J. Patil sir

Kasaba Bawada, Kolhapur

Department of Civil Engineering




Felicitation of Prof. M.J. Patil sir by Prof.Y.D. Kumbhar sir



Students Attending the Expert Lecture

Kasaba Bawada, Kolhapur

Department of Civil Engineering

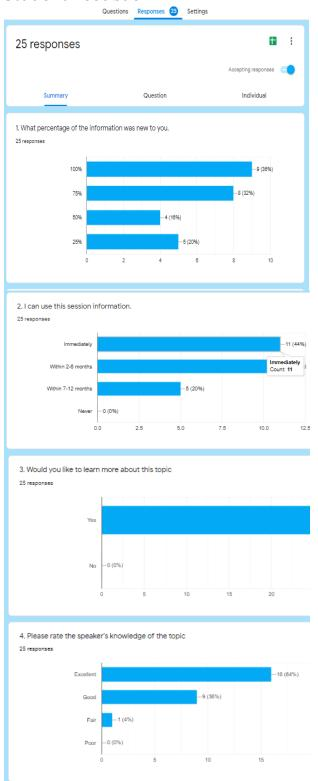


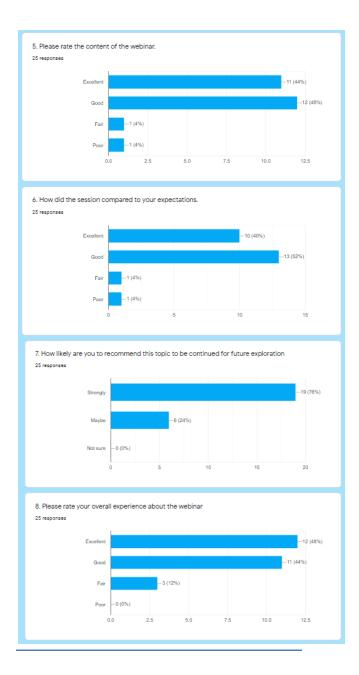
HoD, Guest Mr. Abhijit Patil, Prof.Y.D. Kumbhar and Prof.P.A. Nadgouda in discussion with students post lecture session

Kasaba Bawada, Kolhapur

Department of Civil Engineering

Student Feedback





Kasaba Bawada, Kolhapur

Department of Civil Engineering

Prof. Y.D. Kumbhar Activity Coordinator

Prof. P.A. Nadgauda Subject Teacher Prof.A.M. Joshi HoD